

## INTRODUCTION

- BEHIND THE SCENES OF 777 PILOT BOOKS 1
- 3 OUR VALUES
- THE 777 CREW 7
- SUZUKI ITALIA: HOW TO CHOOSE YOUR IDEAL 8 INFLATABLE BOAT
- ITALIAN STYLE NUVOLARI LENARD 10

### **ONSHORE ITINERARIES**

148	CROATIA	
	The most diverse land of a	ıll

## TECHNICAL SECTION

- CARDINAL MARKS 152
- RULES FOR MANOEUVRING 153
- DAY AND NIGHT IDENTIFICATION OF VESSELS 154
- ESSENTIAL GLOSSARY 156
- NAVIGATION BULLETTINS 158
- 160 BEAUFORT SCALE OF WIND SPEED
- FORMALITIES AND INFO CROATIA 163






## Cartography

- SOUTHERN DALMATIAN ISLANDS 14
- INDEX & KEY TO SYMBOLS 164

### LOCALITIES

- ŠOLTA CROATIA 128 BRAČ • CROATIA 134
- 142 LASTOVO · CROATIA



# TRUST OUR 777 ADVISOR AND LET IT GUIDE YOU TOWARDS YOUR NEXT DESTINATION!

#### 777ilportolano.it is the first website of ports and concessions' reviews that helps you to choose the berth that suits you!

Read the opinions and share your experience with other sailors regarding value for money, safety,

the courtesy and the facilities provided.

## Searching is easy!

With a few clicks you will be provided with a large range of **useful information** to consult for your journey.

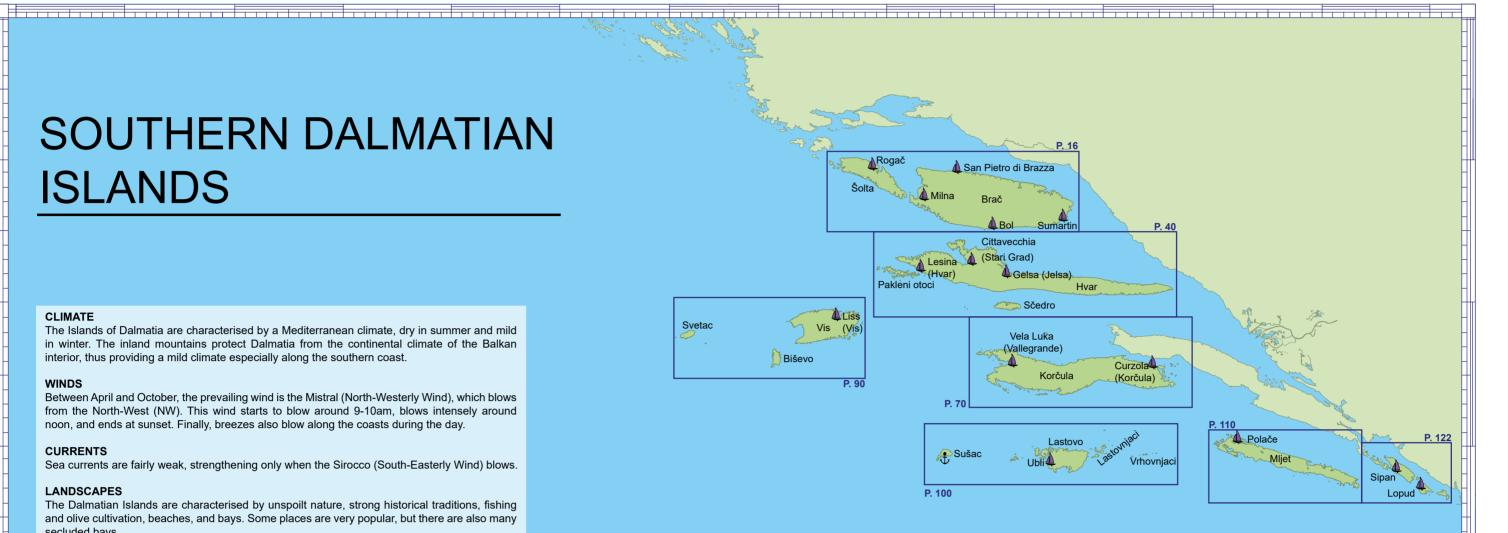


competence and passion



4 | Pilot Book

# SOUTHERN DALMATIAN **ISLANDS**



#### CLIMATE

The Islands of Dalmatia are characterised by a Mediterranean climate, dry in summer and mild in winter. The inland mountains protect Dalmatia from the continental climate of the Balkan interior, thus providing a mild climate especially along the southern coast.

#### WINDS

Between April and October, the prevailing wind is the Mistral (North-Westerly Wind), which blows from the North-West (NW). This wind starts to blow around 9-10am, blows intensely around noon, and ends at sunset. Finally, breezes also blow along the coasts during the day.

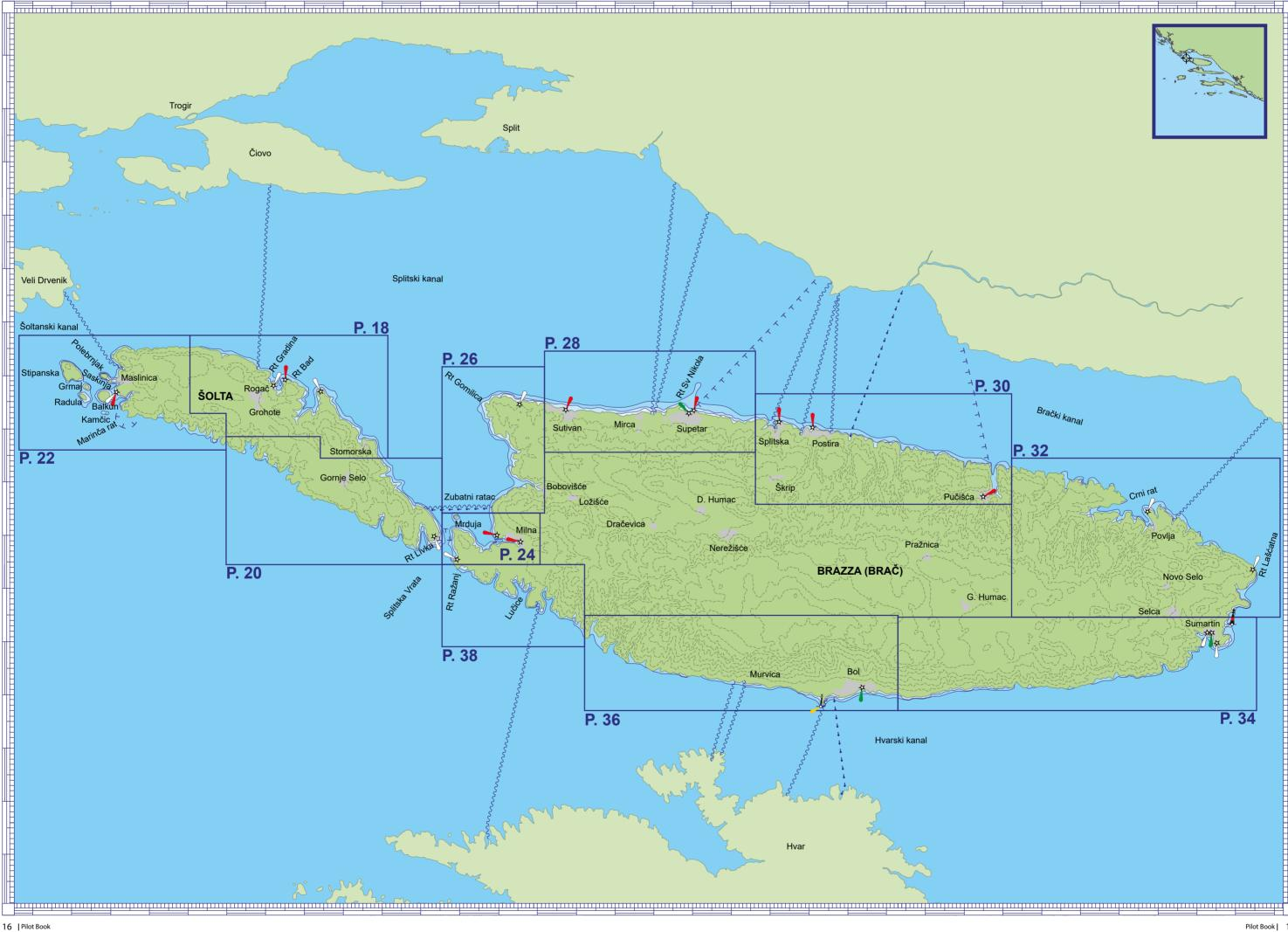
#### CURRENTS

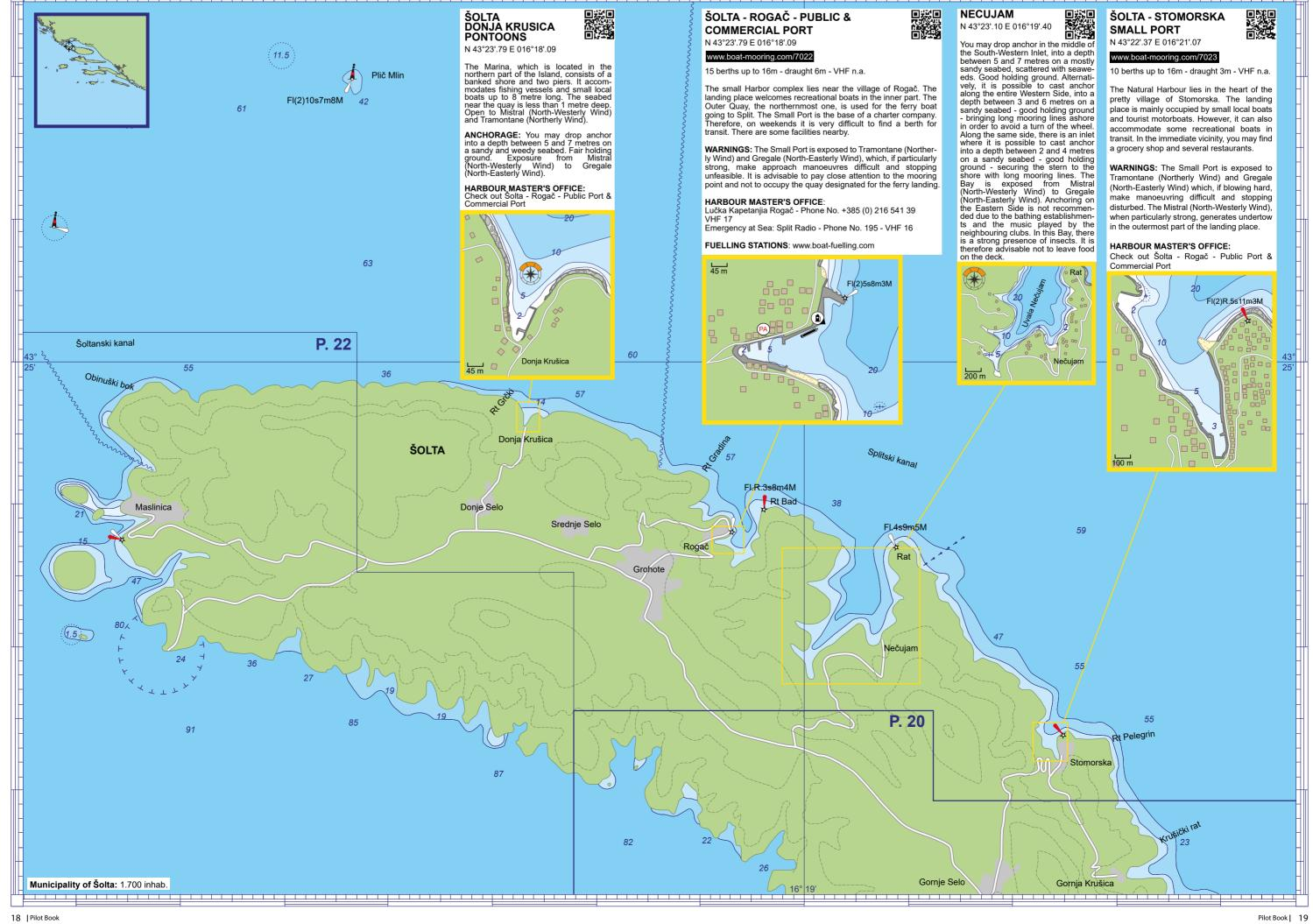
Sea currents are fairly weak, strengthening only when the Sirocco (South-Easterly Wind) blows.

#### LANDSCAPES

The Dalmatian Islands are characterised by unspoilt nature, strong historical traditions, fishing and olive cultivation, beaches, and bays. Some places are very popular, but there are also many secluded bays.

DISTANCES BETWEEN THE MAIN PORTS AND MARINAS IN MILES	<b>,</b> ,	
Rogač - San Pietro di Brazza	9	
San Pietro di Brazza - Milna	7	
Milna - Bol	15	
Bol - Sumartin	10	
Bol - Cittavecchia (Stari Grad)		
Bol - Jelsa		
Cittavecchia (Stari Grad) - Lesina (Hvar)		
Lesina (Hvar) - Lissa (Vis)		
Lesina (Hvar) -Vallegrande (Vela Luka)		
Vallegrande (Vela Luka) - Curzola (Korčula)		
Vallegrande (Vela Luka) - Ubli		
Curzola (Korčula) - Polače		





For shipyards and technical assistance visit the website **boat-experts.com**