

Po Delta

Interregional Park

LANDSCAPES

DISTANCES BETWEEN THE MAIN PORTS AND MARINAS IN MILES

Capodistria (Koper) - Isola

Isola - Portorose - Pontili

Zambrattia - Umago (Umag)

Salvore - Zambrattia

Umago (Umag) - Daila Daila - Cittanova (Novigrad) Cittanova (Novigrad) - Porto Cervara Porto Cervara - Parenzo (Poreč) Parenzo (Poreč) - Mulandarija Mulandarija - Fontane

Fontane - Orsera

Valalta - Rovigno (Rovinj) Rovigno (Rovinj) - Polari

Orsera - Valalta

Polari - Colona Colona - Barbariga

Barbariga - Fasana

Fasana - Valbadon

Valbadon - Pola (Pula)

Pola (Pula) - Verudela Verudela - Bagnole

Bagnole - Promontore

Ancarano (Ankaran) - Capodistria (Koper)

Portorose Pontili - Portorose Porto Turistico Portorose Porto Turistico - Salvore

The coastal landscape of Istria is very gentle. Hills slope gently down to the sea and, in the distance, you can see the Ćićarija Mountainous Plateau. The old villages embellish the landscape with their Venetian

architecture and bell towers reminding us of St. Mark. Lighthouses of Cape Savudrija, San Giovanni in

Pelago (or Svjetionik Hrid Sv. Ivan na pučini), and Porer are also particularly beautiful thanks to their archi-

tecture. A myriad of islets and rocks complete the beauty of the area.

6 2

6

10

4

4

Sacca dei

Scardovari

N 44°50'.38 E 012°17'.38

GORO - MARINA & FISHING HARBOUR

360 berths up to 16m - draught 2.1m - VHF 09

namely, Goro belongs to the latter region.

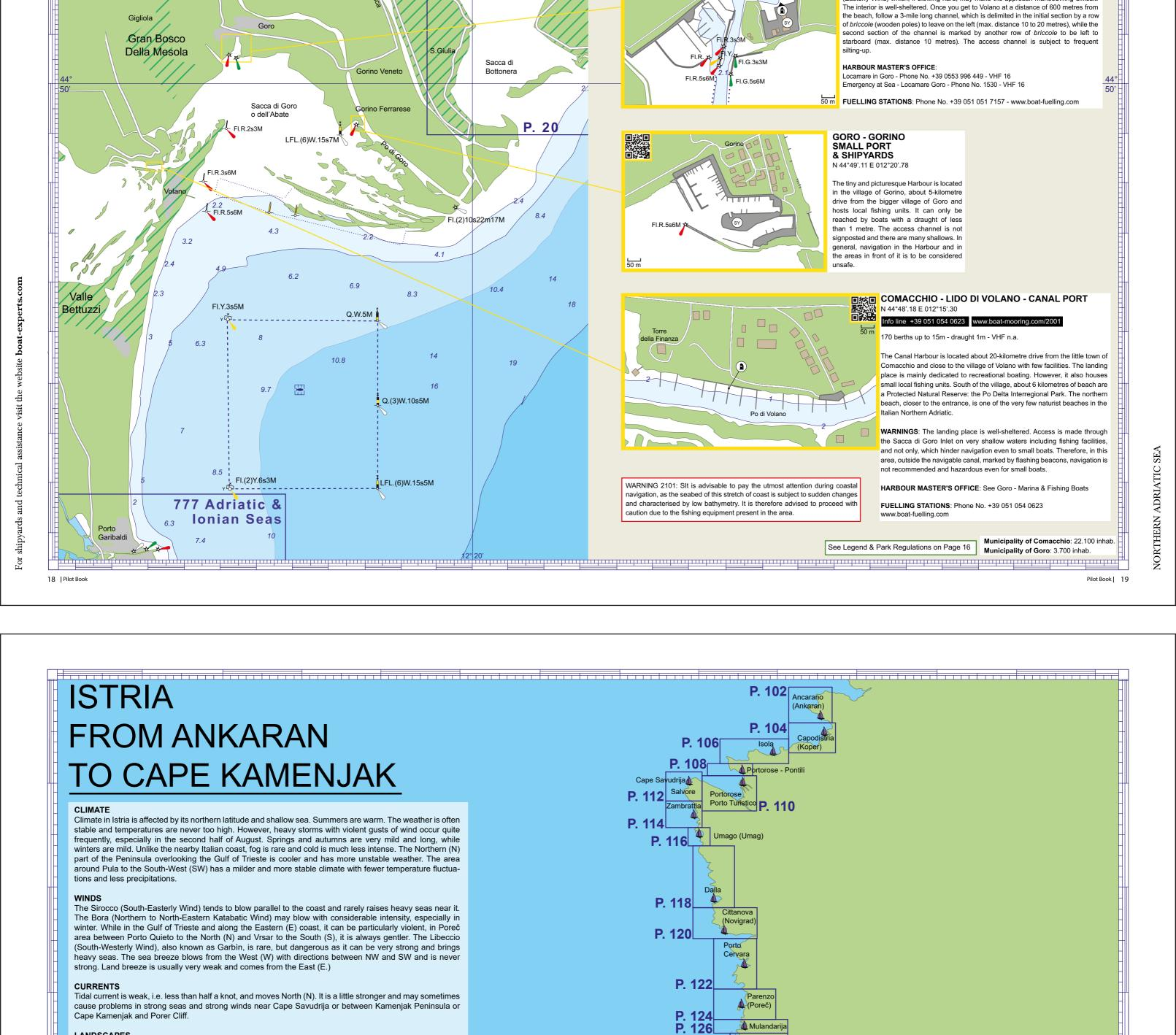
Info line +39 051 051 7157 www.boat-mooring.com/2003

The Harbour complex is located close to the picturesque village of Goro. The landing place is split into two main areas: the Basin located to the south-west, immediately at the entrance, hosts mainly recreational boats and small local fishing boats, while the Basin to the north hosts mainly fishing boats. The Harbour is located in the innermost part of

the Sacca di Goro Inlet. The village is near the beautiful Natural Park of Gran Bosco della $\,$

Mèsola and the Benedictine Abbey in Santa Maria di Pomposa dating back to1026, renowned for its beautiful mosaics. The Po River divides Veneto from Emilia-Romagna,

WARNINGS: The entrance is exposed to Sirocco (South-Easterly Wind) and Levanter (Easterly Wind) which, if blowing hard, may make the approach manoeuvring difficult.



P. 128

P. 130

P. 132

P. 134

Orse

P. 136 San Giov

P. 138

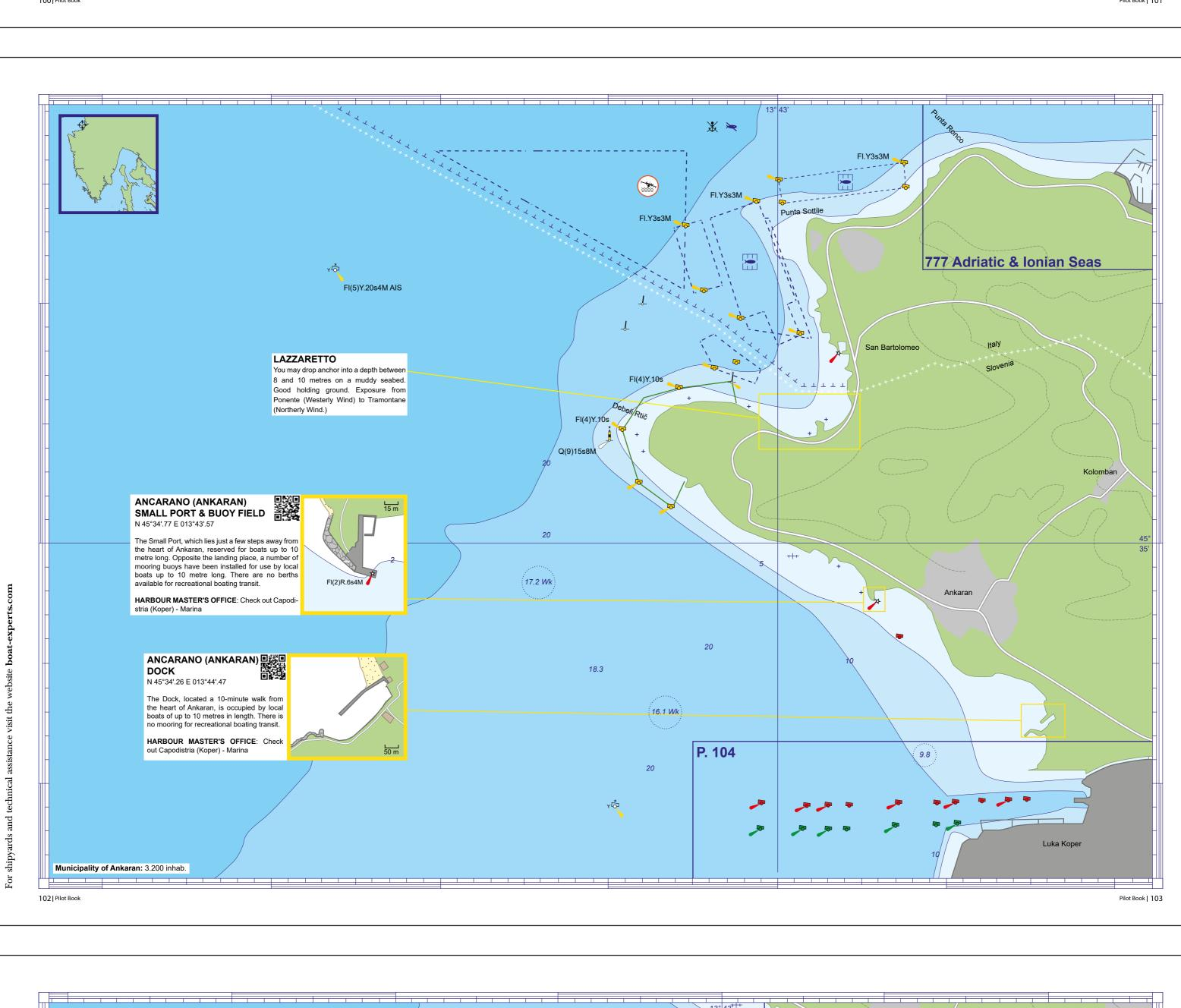
P. 140


P. 142

Barbariga

P. 146 (Pula)

P. 150





NORTHERN ADRIATIC SEA

NORTHERN ADRIATIC SEA